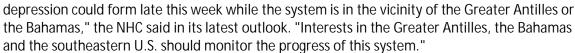
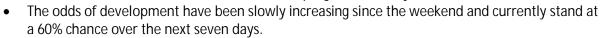


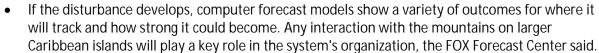
July 30, 2024

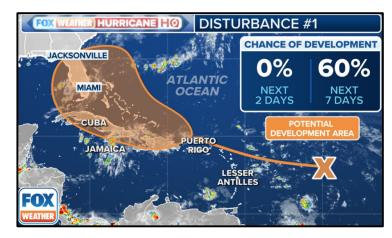
Tropical Activity Atlantic - Disturbance #1

- According to the National Hurricane Center (NHC), a large tropical wave centered several hundred miles east of the Lesser Antilles is producing limited shower activity due to environmental dry air.
- "Conditions are forecast to become a little more conducive for development over the warmer waters of the southwestern Atlantic Ocean, and a tropical









Joint Preliminary Damage Assessments							
State	Event	Number of Counties for IA					
		Requested	Completed	Start-End			
	N/A						

Pending Individual Assistance Declaration Request								
State	Event	Date Submitted	Approved/Denied/ Pending	Number of Counties/Tribes				
MN*	Severe Storms and Flooding June 16 and continuing	June 27	Approved	19 Counties				
SD	Severe Storms, Straight-line Winds, and Flooding Jun 16-Jul 8	July 26	Pending	9 Counties				

^{*}Award of task order to contractor pending



July 30, 2024

WSP USA Inspection Services Active Disasters								
Disaster Number and State	Disaster Type	Number of Counties Declared	Days Since Launch	Registration Deadline				
4757 MI	Flooding	9 Counties	168	5/8/2024				
4781 TX	Severe Storms & Flooding	40 Counties	71	8/15/2024				
4788 AR	Severe Storms, Straight-Line Winds, Tornadoes and Flooding	8 Counties	59	8/28/2024				
4790 MS	Severe Storms, Straight-Line Winds, Tornadoes, and Flooding	6 Counties	48	8/09/2024				
4798 TX	Hurricane Beryl	15 Counties	16	9/10/2024				
4804 KY	Severe Storms, Straight-Line Winds, Tornadoes, Landslides/ Mudslides	15 Counties	5	9/23/2024				

WSP USA INSPECTION SERVICES ACTIVITY

